PUBLIC FACILITIES REPORT

Prepared for the

CATALINA AT WINKLER PRESERVE COMMUNITY DEVELOPMENT DISTRICT

LEE COUNTY, FLORIDA

August 15, 2017

Prepared by:

BARRACO AND ASSOCIATES

2271 McGregor Boulevard Fort Myers, Florida 33901

No. 38536

Carl A. Barraco, P.E.

Florida Registration No. 38536 Florida Certificate of Authorization 7995

TABLE OF CONTENTS

<u>Page Number</u>
PURPOSE AND SCOPE1
GENERAL INFORMATION1
PUBLIC FACILITIES2
A. Potable Water Facilities2
B. Wastewater Facilities2
C. Water Management System3
PROPOSED EXPANSIONS OVER THE NEXT SEVEN YEARS3
A. Water and Wastewater Facilities3
B. Water Management System3
REPLACEMENT OF FACILITIES

LIST OF EXHIBITS

EXHIBIT 1LOCATION MAP
EXHIBIT 2POTABLE WATER SYSTEMS
EXHIBIT 3SANITARY SEWER SYSTEMS
EXHIBIT 4 WATER MANAGEMENT SYSTEM
APPENDIX A FLORIDA STATUTES SECTION 189.08
APPENDIX BLEE COUNTY ORDINANCE 05-16
APPENDIX CLEGAL DESCRIPTION OF PROPERTY
APPENDIX DSFWMD ENVIRONMENTAL RESOURCE PERMIT AND STAFF REPORT
APPENDIX ESFWMD ENVIRONMENTAL RESOURCE PERMIT CERTIFICATION
APPENDIX FFLORIDA DEPARTMENT OF ENVIRONMENTAL PROTECTION WASTEWATER CLEARANCE
APPENDIX GDEPARTMENT OF HEALTH AND REHABILITATIVE SERVICES WATER CLEARANCE
APPENDIX HAPPROVED LEE COUNTY DEVELOPMENT ORDER
APPENDIX ILEE COUNTY CERTIFICATE OF COMPLETION

Note: Exhibits 1 through 4 are included in this report. Refer to the Florida Statutes to obtain Appendix A and the Catalina at Winkler Preserve Community Development District Public Facilities Report dated August 22, 2007 to obtain Appendices B through I.

PURPOSE AND SCOPE

This report is provided at the request of the Catalina at Winkler Preserve Community Development District (the District) to comply with the requirement of 189.08, Florida Statutes, regarding the Special District Public Facilities Report. It is the intention of this report to provide general descriptions of public facilities owned by the District together with any currently proposed facility expansion programs within the next seven years.

GENERAL INFORMATION

The Catalina at Winkler Preserve Community Development District is located in Lee County, Florida, and was established on September 13, 2005 by Lee County Ordinance 05-16 by the Lee County Board of County Commissioners. The District primarily provides stormwater management services and, in the past, provided capital improvements for wastewater and water facilities, which have been dedicated to and are currently owned, operated and maintained by Lee County Utilities (LCU). The District is approximately 3,900 feet in length, 1,200 feet in width, and its area encompasses approximately 111.27 acres. The District is comprised of single family residential and common areas (sidewalks, roadway islands, amenities centers, etc.). Development of the District was undertaken and completed in three phases as follows:

Phase I – The first phase of improvement included an area of 49.18 acres, and contains 170 single family units. The phase is bound to the west by Winkler Road, to the north and south by the District boundary line, and to the east by Phase 3. Construction of this phase is complete and all water and sewer utilities have been dedicated to and accepted by LCU.

Phase II – This phase included 1.08 acres, and contains the amenity center. This phase is complete and all water and sewer utilities have been dedicated to and accepted by LCU.

Phase III - This phase of the district included an area of 43.16 acres, and contains 112 single family units. The phase is bound to the north and south by the District boundary line, to the west by Phase 1 and to the east by the wetland preserve. Construction of this phase is complete and all water and sewer utilities have been accepted by LCU.

The remainder of the District is conservation/preservation area.

PUBLIC FACILITIES

A. Potable Water Facilities

- 1. The District is supplied potable water from LCU. The potable system within the District was constructed by the District and dedicated to LCU. The estimated demand on the system based on a peaking factor of three is 213,030 gallons per day. There are two points of connection of the water distribution system within the District and the remainder of the LCU system. The main connection of the potable water system within the District is at the entrance to the District along Winkler Avenue; the looping connection point is located on the District's south boundary line.
- 2. The District does not provide water treatment, nor does the District add pressure to the system. Both treatment and pressure of the water are supplied by LCU. The potable water facilities provide water for potable consumption and fire protection.
- 3. Water distribution facilities were constructed throughout all phases of the District. These facilities consist of approximately 10,500 linear feet of 8 inch diameter watermain, together with valves and fittings. Individual service to the existing residential units is typically provided by 1-inch diameter pipe. A Florida Department of Health Water Clearance has been obtained for all phases of the project. Dedication of utilities to LCU was completed for Phases 1 and 3 on September 26, 2006 and August 14, 2007, respectively. Lee County Utilities owns, operates, and maintains all potable water facilities within the District.

B. Wastewater Facilities

Wastewater collection facilities are located throughout the site. The 1. wastewater facilities are owned by LCU, and connect into the LCU System at the tie-in point located at the main entrance along Winkler Road. The wastewater facilities consist of approximately 9,300 linear feet of 8 inch diameter gravity sewers, 2,200 linear feet of 6" diameter force main, 1 lift station, and 44 wastewater manholes. The lift station design capacity for peak flows is 214,500 GPD. The pump used is a Flygt Model CP 3152 with a design pumping rate of 243.1 gpm. A Florida Department of Environmental Protection Wastewater Clearance has been obtained for all phases of the project. Dedication of utilities to LCU was completed for Phases 1 and 3 on September 26, 2006 and August 14, 2007, respectively. Lee County Utilities owns, operates, and maintains all wastewater facilities within the District.

2. Lee County Utilities utilizes its Fiesta Village Wastewater Treatment Plant for treatment of wastewater generated by the District. Treatment processes include pretreatment, secondary wastewater treatment, filtration, and disinfection. Lee County Utilities has committed to serve the needs of the District within the permitted capacity of the municipal wastewater treatment facility.

C. Water Management System

The water management system, which has been entirely completed, 1. consists of a single 93.66 acre basin, three interconnected lakes comprising 23.57 acres, and 17.62 acres of preserved wetlands. Surface water is treated and attenuated through the system of interconnected lakes in order to meet all South Florida Water Management District (SFWMD) standards for discharge and water quality. A control elevation for the system was set at 2.50' NGVD, minimum roads were set at 6.0' NGVD, minimum perimeter berms were set at 4.70' NGVD, and finished floors were set at the required minimum Federal Emergency Management Agency (FEMA) flood zone elevation of 11.0' NGVD, as shown on FIRM community panel No. 125124 0435B. The District constructed the surface water management system and owns the lake area which provides treatment and attenuation of stormwater runoff. The District is also responsible for operation and maintenance of the system in accordance with SFWMD Environmental Resource Permit (ERP) # 36-04616-P which was originally issued to Winkler Preserve LLC. After certification of the surface water management system to the SFWMD, the permit and operation and maintenance of the system was transferred to the District.

PROPOSED EXPANSIONS OVER THE NEXT SEVEN YEARS

A. Water and Wastewater Facilities

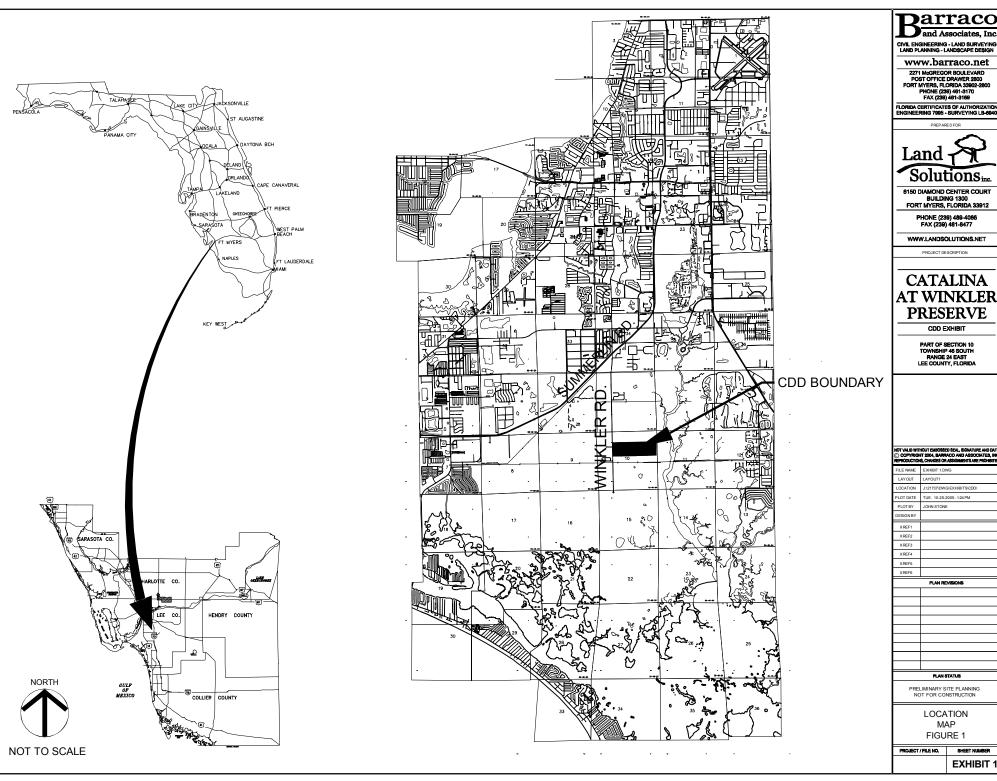
There are no current plans for expansion of water and wastewater facilities within the district over the next seven years.

B. Water Management System

There are no current plans for expansion of the water management system within the district over the next seven years, however, ongoing standard maintenance of the water management system lake slopes and preserve areas will be performed.

REPLACEMENT OF FACILITIES

The District currently has no plans for replacement of any District owned facilities.



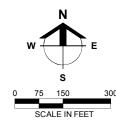


BUILDING 1300 FORT MYERS, FLORIDA 33912

CATALINA AT WINKLER **PRESERVE**

O COPYRIGHT 2004, BARRACO AND ASSOCIATES, INC REPRODUCTIONS, CHANGES OR ASSIGNMENTS ARE PROHIBITED		
FILE NAME	EXHIBIT 1.DWG	
LAYOUT	LAYOUT1	
LOCATION	J:\21737\DWG\EXHIBITS\CDD\	
PLOT DATE	TUE. 10-25-2005 - 1:24 PM	
PLOT BY	JOHN STONE	
DESIGNBY		
XREF1		
XREF2		
XREF3		
XREF4		
XREF5		
XREF6		
	PLAN REVISIONS	

SHEET NUMBER **EXHIBIT 1**



LEGEND

WATER MAIN

DISTRICT BOUNDARY

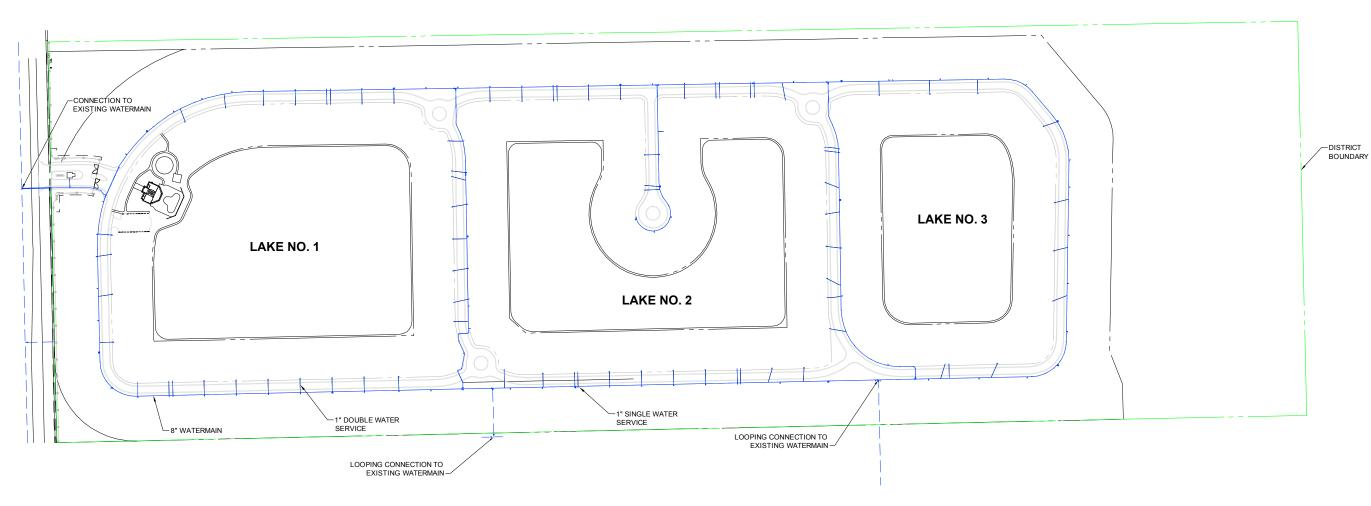


EXHIBIT 2

CATALINA @ WINKLER PRESERVE POTABLE WATER SYSTEMS CONSTRUCTED BY THE DISTRICT, DEDICATED TO LEE COUNTY UTILITIES FOR OWNERSHIP, OPERATION, AND MAINTENANCE

Parraco

CIVIL ENGINEERING - LAND SURVEYING LAND PLANNING - LANDSCAPE DESIGN

| www.barraco.net

2271 McGREGOR BLVD., SUITE 100 POST OFFICE DRAWER 2800 FORT MYERS, FLORIDA 33902-2800 PHONE (239) 461-3170 FAX (239) 461-3169

FLORIDA CERTIFICATES OF AUTHORIZATION ENGINEERING 7995 - SURVEYING LB-6940

PREPARED FOR

CATALINA AT WINKLER PRESERVE

COMMUNITY DEVELOPMENT DISTRICT

PROJECT DESCRIPTION

CATALINA AT WINKLER PRESERVE

CDD EXHIBIT

PART OF SECTION 10 TOWNSHIP 46 SOUTH RANGE 24 EAST LEE COUNTY, FLORIDA

THIS PLAN IS PRELIMINARY AND INTENDED FOR CONCEPTUAL PLANNING PURPOSES ONLY.

SITE LAYOUT AND LAND USE INTENSITIES OR DENSITIES MAY CHANGE SIGNIFICANTLY BASED UPON SURVEY, ENGINEERING, ENVIRONMENTAL AND / OR REGULATORY CONSTRAINTS AND / OR OPPORTUNITIES.

NOT FOR CONSTRUCTION

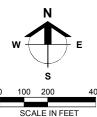
DRAWING NOT VALE WITHOUT SEAL SIGNATURE AND DATE
© COPYRIGHT 2017, BARRACO, AND ASSOCIATES, IN
REPRODUCTION, CHANGES OR ASSIGNMENTS ARE PROHISITED
FILE NAME
CDD—EXHIBIT-2-WATER-MAR-DWG
LOCATION
J:21737/DWGUEXHIBITSCDD;
PLOT DATE
TUE. 7-18-2017 - 8:53 AM
PLOT BY
WES KAYNE


CROSS REFERENCED DRAWINGS

PLAN STATUS

PROJECT / FILE NO. SHEET NUMBER

22271 EXHIBIT 2





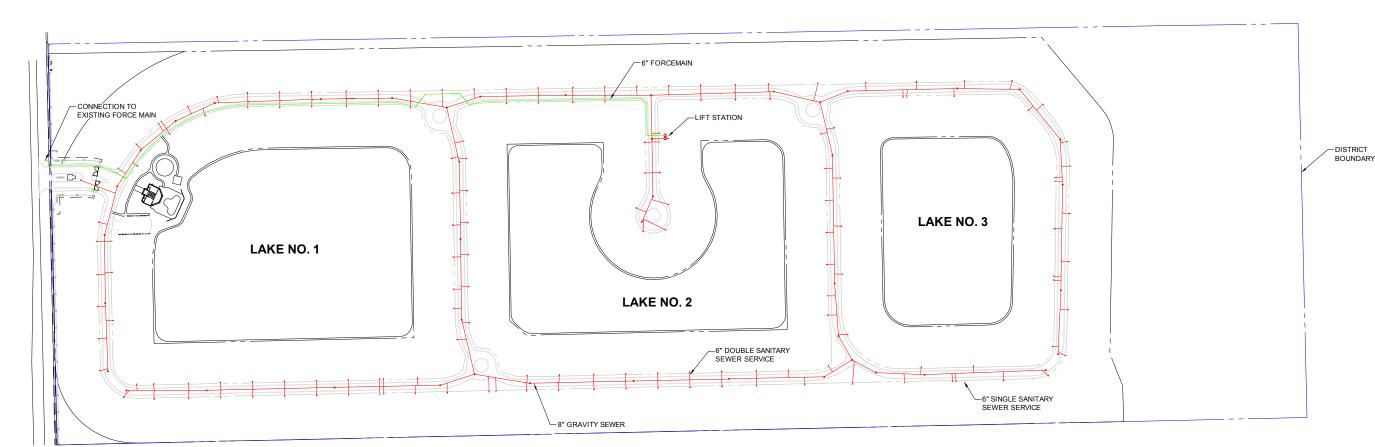


EXHIBIT 3

CATALINA @ WINKLER PRESERVE POTABLE WASTEWATER SYSTEMS CONSTRUCTED BY THE DISTRICT, DEDICATED TO LEE COUNTY UTILITIES FOR OWNERSHIP, OPERATION, AND MAINTENANCE

Barraco and Associates, Inc.

CIVIL ENGINEERING - LAND SURVEYING LAND PLANNING - LANDSCAPE DESIGN

www.barraco.net

2271 McGREGOR BLVD., SUITE 100 POST OFFICE DRAWER 2800 FORT MYERS, FLORIDA 33902-2800 PHONE (239) 461-3170 FAX (239) 461-3169

FLORIDA CERTIFICATES OF AUTHORIZATION ENGINEERING 7995 - SURVEYING LB-6940

PREPARED FOR

CATALINA AT WINKLER PRESERVE

COMMUNITY DEVELOPMENT DISTRICT

PROJECT DESCRIPTION

CATALINA AT WINKLER PRESERVE

CDD EXHIBIT

PART OF SECTION 10 TOWNSHIP 46 SOUTH RANGE 24 EAST LEE COUNTY, FLORIDA

THIS PLAN IS PRELIMINARY AND INTENDED FOR CONCEPTUAL PLANNING PURPOSES ONLY.

SITE LAYOUT AND LAND USE INTENSITIES OR DENSITIES MAY CHANGE SIGNIFICANTLY BASED UPON SURVEY, ENGINEERING, ENVIRONMENTAL AND / OR REGULATORY CONSTRAINTS AND / OR OPPORTUNITIES.

NOT FOR CONSTRUCTION

© COPYRIGHT 2017, BARRACO AND ASSOCIATES, IRREPRODUCTION, CHANGES OR ASSOCIATES, PROHIBITE FILE NAME CDD-EXHIBIT-3-SEWER-MAP, DWG LOCATION J.121737/DWG/EXHIBITSCDD PLOT DATE TUE. 7-18-2017 -8-49 AM PLOT BY WES KAYNE

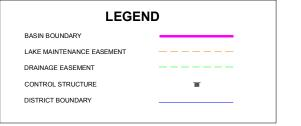
CROSS REFERENCED DRAWINGS

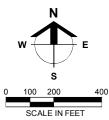
PLAN REVISIONS

PLAN STATUS

PROJECT / FILE NO. SHEET NUMBER

EXHIBIT 3





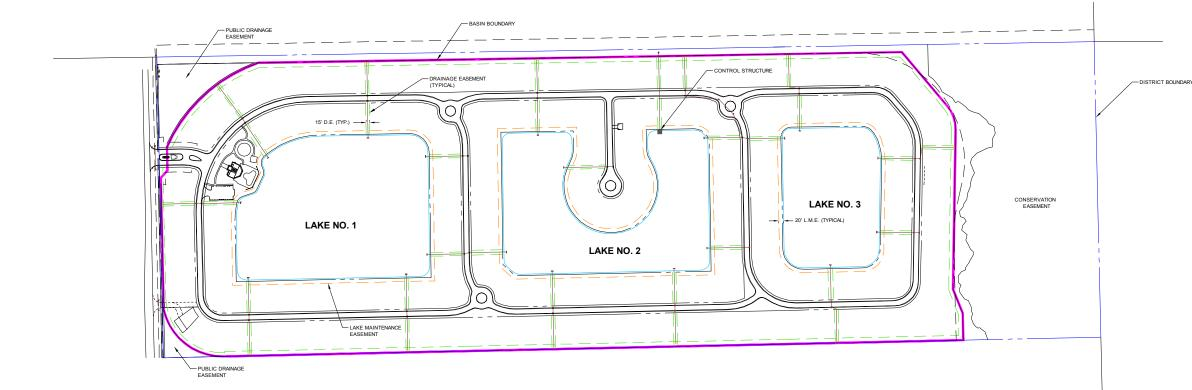


EXHIBIT 4 CATALINA @ WINKLER PRESERVE COMMUNITY DEVELOPMENT DISTRICT SURFACE WATER MANAGEMENT SYSTEM

and Associates, Inc

CIVIL ENGINEERING - LAND SURVEYING LAND PLANNING - LANDSCAPE DESIGN

www.barraco.net

2271 McGREGOR BLVD., SUITE 100 POST OFFICE DRAWER 2800 FORT MYERS, FLORIDA 39902-2800 PHONE (239) 461-3170 FAX (239) 461-3169

FLORIDA CERTIFICATES OF AUTHORIZATION ENGINEERING 7995 - SURVEYING LB-6940

CATALINA AT WINKLER **PRESERVE**

COMMUNITY DEVELOPMENT DISTRICT

PROJECT DESCRIPTION

CATALINA AT WINKLER **PRESERVE**

CDD EXHIBIT

PART OF SECTION 10 TOWNSHIP 46 SOUTH RANGE 24 EAST LEE COUNTY, FLORIDA

THIS PLAN IS PRELIMINARY AND INTENDED FOR CONCEPTUAL PLANNING PURPOSES ONLY.

SITE LAYOUT AND LAND USE INTENSITIES OR DENSITIES MAY CHANGE SIGNIFICANTLY BASED UPON SURVEY, ENGINEERING, ENVIRONMENTAL AND / OR REGULATORY CONSTRAINTS AND / OR OPPORTUNITIES.

NOT FOR

CONSTRUCTION WING NOT VALID WITHOUT SEAL, SIGNATURE AND DATE COPYRIGHT 2017, BARRACO AND ASSOCIATES, IN RODUCTION, CHANGES OR ASSIGNMENTS ARE PROHIBITED OCATION J:\21737\DWG\EXHIBITS\CDD\ LOT DATE TUE. 7-25-2017 - 6:42 AM PLOT BY WES KAYNE CROSS REFERENCED DRAWINGS PLAN REVISIONS

> PROJECT / FILE NO. SHEET NUMBER

22271 **EXHIBIT 4**